



## **GOES & GeoXO Updates**

Daniel Gillies

GOES-R & GeoXO Deputy Program Systems Engineer, NOAA

**GOES DCS Technical Working Group** 

Chesapeake, VA – April 2, 2024



### **GOES-U Launch**

- GOES-U is being prepared for a June 25<sup>th</sup>, 2024 launch
  - Spacecraft is at Cape Canaveral / Astrotech
  - Launch Vehicle: Falcon Heavy
  - Launch Site: LC-39A
- GOES-U will be designated as GOES-19

#### **Operations Post Launch**

- GOES-19 will undergo checkout in 89.5W location
- Following Post Launch Testing & Handover → 79.2W
  - Co-located with GOES-16 @ 79.5W
- GOES-19 operational late March 2025
- GOES-16 Will go into storage
- Future of GOES-14 and -17 in discussion









# **GOES End of Life – Inclination Drift**



The Geo Program is evaluating the potential to increase the operational life of the GOES-R series spacecraft by ceasing North-South Station-keeping (NSSK) as spacecraft approach end of life

- Significant amount of fuel can be saved on NSSK, both in storage or in operational mode, extending the life of the mission. Protects against alternative: coverage gaps in event of GeoXO delay for any reason
- Has been done in the past on previous missions (e.g. GOES-10, EWSG)
- 5-degrees has been determined to be a 'sweet-spot' between fuel savings and operational/technical complexity
  - Spacecraft will take approximately 6 years to drift to 5 degree inclination
- East-West station-keeping is maintained; Spacecraft performs yaw-steering to maintain 'normal' E-W scan pattern

# Earliest operational implementation would be on GOES-16 in late 2029 (in storage location, current EoL projected to be Q1 2033), followed by GOES-18 and GOES-19 in 2030s

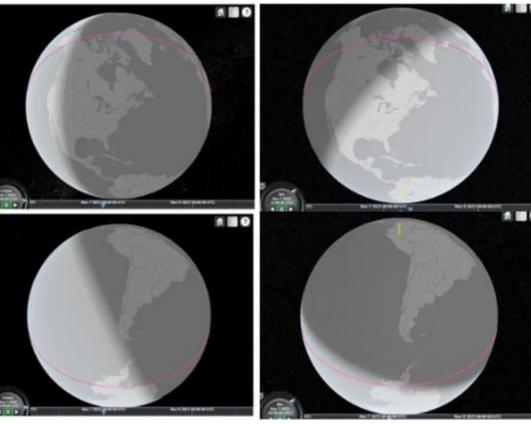
- Spacecraft will appear to perform a thin figure-8 relative to ground track around nominal equatorial slot
  - Results in adjustments to imager field of regard and user facing RF comms coverage areas
- Testing to be performed on GOES-17 in near term



## ABI Field of Regard Comparison at Max Inclination







Maximum Reduction in Northern Coverage (GOES-E @ -5 Deg Inclination

Maximum Reduction in Southern Coverage (GOES-E @ +5 Deg Inclination

Red Line denotes observable earth from nominal inclination Due to fixed grid remapping, no additional observable area will be available



# **User Facing Comms Summary**



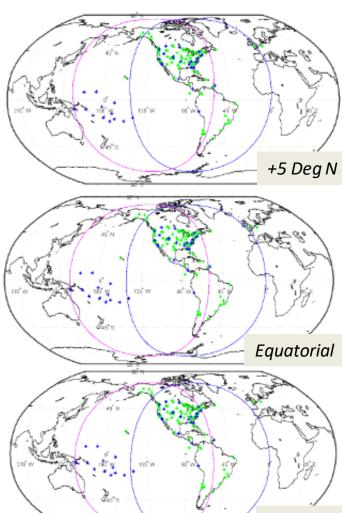
- As part of the coordination of potential RF aux comms impacts of performing inclination float, Geo Program has been coordinating with the OSPO Direct Services Branch to assess impacts to Auxilliary Communications Services on User Facing Interfaces
  - User Facing Auxilliary Communications Services links include:
    - Data Collection System (DCS)
      - DCPR Uplink (Data Collection Platform to Geo)
      - DCPR Downlink (Geo to User Direct Readout)
      - DCPC (Geo to Data Collection Platform) Not Currently Utilized / Receiver in Development
    - GOES Rebroadcast (GRB)
      - GRB Downlink (Geo to User Direct Readout)
    - High Rate Information Transmission / Emergency Managers Weather Information Network (HRIT/EMWIN)
      - HRIT/EMWIN Downlink (Geo to User Direct Readout)
    - Search and Rescue Satellite-Aided Tracking (SARSAT)
      - SARSAT Uplink (Device to Geo)
      - SARSAT Downlink (Geo to Direct Receive)
- Supporting OSPO SPSD/DSB in coordination and risk assessment in event inclination float implemented for operational GOES spacecraft



## **RF User Comms Impact Summary**

Potential impacts of inclination float on user facing auxiliary communications can be broken into three categories based on user site location

- A) Locations well within coverage area
  - Sites with > 10 deg of elevation to equatorial GOES
  - Primarily driven by receiver / transmitter antenna patterns / margin
    - Omni-directional systems not impacted (i.e. SARSAT Uplinks, some DCPR)
    - Highly directional antennas may experience decrease in link margin without tracking
- B) Locations near Northern / Southern Edges of Coverage Area
  - Sites with < 10 deg of elevation to equatorial GOES
  - Same primary drivers as A, but low elevation angle sites should consider local obstacles (terrain, buildings, etc)
  - During a portion of day, sites will be outside "official" coverage area from spacecraft
- C) Locations at Northern / Southern Edges of Coverage Area
  - Sites near 5 deg elevation ( < 5 deg not "officially" covered by GOES)
    - Represented by the lines at left
  - These sites will be outside of official coverage area for half of the day
  - Greatest risk of loss of coverage



- 5 Deg S

# **GeoXO** Constellation



<u>GEO-West</u> Visible/Infrared Imager Lightning Mapper Ocean Color

+ DCS



<u>GEO-Central</u> Hyperspectral Infrared Sounder Atmospheric Composition Partner Payload



<u>GEO-East</u> Visible/Infrared Imager Lightning Mapper Ocean Color

+ DCS





#### Lifecycle Updates

- Mission Definition Review (MDR): December 2024
- Preliminary Design Review (PDR): FY2025
- Critical Design Review (CDR): FY2027
- Initial Launch Capability (ILC): FY2032

### **Procurement Updates**

- Imager (March 2023) & Sounder (September 2023) Contracts Awarded
- Spacecraft RFP Released (September 2023) & Responses Received / In Evaluation

#### Spectrum Updates

- NTIA Stage 1 Certification Approved April 2023
- NTIA Stage 2 Certification Submitted October 2023 → Anticipated Cert Late 2024

	FY <b>2020</b>			2025	1 1	2030	2035
Timeline		FORMULATION					
	REQUIREMENTS		PRELIM	NARY DESIGN		USER READINESS	to 2055
	DEFINITION			CRITICA	L DESIGN	INTEGRATION AND TEST	LAUNCH AND OPERATION
				USER NEEDS ASSESSMENT			



## GeoXO Spacecraft Orbit Locations



Satellite Orbit Location	Location
East (GeoI)	75° W
West (GeoI)	137° W
Central (GeoS)	105° W
Storage Location 1	94° W
Storage Location 2	92° W
Check-out	88° W




## **GeoXO** Instruments




### GOES-R provides Visible/Infrared Imagery, Lightning, and Space Weather data:

- Essential for short-range forecasting, issuing severe weather watches and warnings, and monitoring hazardous environmental conditions including tropical storms, severe storms, damaging winds, snow, ice, flooding, fog, fires, smoke, and volcanic ash
- GOES-R Imagery, Lightning, and Space Weather data included in User Facing Comms



Vis/Near-IR Imagery

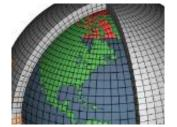
#### Lightning Mapping




### GeoXO will continue and improve Imagery and Lightning data and add new observations:

- Hyperspectral IR Sounder for numerical weather prediction and local nowcasting
- Ocean Color Instrument for monitoring dynamic coast/ocean features, ecosystem change, water quality, and hazards
- Atmospheric Composition Instrument for monitoring air quality and the linkage between air quality, weather, and climate
- No space weather instruments  $\rightarrow$  SWO

#### **IR Sounding**



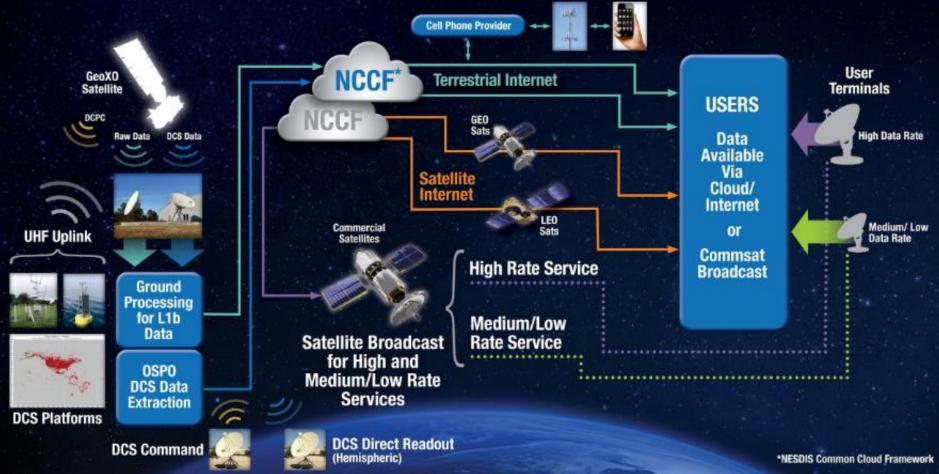


Ocean Color





## **GeoXO** Data Distribution





# GeoXO User Facing Comms Overview



GEOSTATIONARY EXTENDED ORSEPVATIONS				
	GOES-R Series	GeoXO Series		
Data Collection System ( <b>DCS</b> )	Data Collection Platform Report (DCPR) - UHF Data Collection Platform Command (DCPC) - UHF Hemispherical Direct Readout – L-Band*	Data Collection Platform Report (DCPR) - UHF Data Collection Platform Command (DCPC) - UHF Hemispherical Direct Readout – L-Band**		
GOES Rebroadcast ( <b>GRB</b> )	Hemispherical L-Band	Cloud Dissemination & Commercial RF (Band TBD)		
High Rate Information Transmission ( <b>HRIT</b> ) / Emergency Managers Weather Information Network ( <b>EMWIN</b> )	Hemispherical L-Band	Cloud Dissemination & Commercial RF (Band TBD) – No GeoXO Transponder		
Search and Rescue Satellite Aided Tracking System ( <b>SARSAT</b> )	GEOSAR via GOES	Not included in GeoXO Spacecraft – Served by MEOSAR Constellations		
*GOES-R L-Band Downlink Center Frequency 1679.9 (U.S. Domestic) 1680.2 (International				

Hemispherical: > 5 deg ground elevation angle to spacecraft

\*\*GeoXO L-Band Downlink Center Frequency 1691.9 (U.S. Domestic) 1692.2 (International)

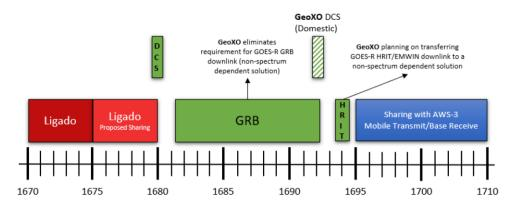




#### GeoXO User Facing Communications Center Frequencies

FREQUENCY (MHz)	DIRECTION	Description	
401.7, 401.85, 402.0, 402.4;	E-S	DCS Pilot & DCPR Uplink	
401.7-402.4	E-S	·	
2032.775; 2032.825	E-S	DCPC Uplink	
468.775;468.825	S-E	DCPC Downlink	
1691.9 (U.S. Domestic)	S-E	DCPR Downlink (DRGS)	
1692.2 (International)	J-L	Der N Dowinnik (DROS)	

### **GOES-R vs. GeoXO User Facing Communications**



Frequency (MHz)



## **GeoXO High Rate Service**



## **GOES-R**

GOES Rebroadcast (GRB)

- Instrument data collected via GOES
- Downlinked to NOAA, Processed
- Uplinked as the GRB
- Distributed L-Band Hemispherical Broadcast
  - Dual Circular Polarization, 31 Mbps
- L1b Imagery (ABI), Lightning (GLM), Space
  Weather/Solar Instrument Data



Typical GRB Receiving Antennas

## GeoXO

GeoXO High Rate Service (Notional)

- Instrument data collected via GeoXO
- Downlinked to NOAA, Processed (Cloud TBD)
- Primary Distribution: NCCF
- Selected Products Passed to Commercial Provider,
  Uplinked to Commercial Communications Satellite
- Broadcast service, TBD Band, ~50 Mbps (TBR)
  - Sized based on GRB ABI L1b Continuity
- Comparable Architectures: Eutmetcast, GNC-A



C-Band GNC-A (El Salvador)



1.8m Ku Eumetcast



# GeoXO Medium/Low Rate Service



# GOES-R

HRIT/EMWIN

- L-2+ Products from GOES & Partner Satellites
- Tropical Storm Products
- EMWIN alerts, watches, warnings, observations, forecasts and climate products in text and image formats
- 400 kbps data transmission





## GeoXO

### GeoXO Medium/Low Rate Service (Notional)

- Equivalent to GOES-R: Configurable product set based on user needs and requirements
- GeoXO products from NCCF + other selected
  Products Passed to Commercial Provider,
  Uplinked to Commercial Communications Satellite
- Broadcast service, TBD Band, ~1 Mbps (TBR)
  - Not necessarily distinct from High Rate, but need to balance efficiency vs. user accessibility



1.25m Ku Eumetcast

Professional (L) vs. Homebrew (R) HRIT/EMWIN Antennas



## **NOAA DCS Features on GeoXO**



DCS will remain free!

All Current Features!

- UHF Uplink to GeoXO from Data Collection Platforms 401.701 to 402.09925 MHz in 566 Channels
- Hemispheric L-band Downlink Received by NOAA or directly by user
- Multiple Communication Protocols ASCII or Pseudobinary
- Data Access via NOAA web access, open source access (e.g. OpenDCS), or direct receive

New Features Expected Prior to and During GeoXO

- Improved User Web Access and Analytics from NOAA website
- Remote configuration changes via Commanding Capability UHF transponder signals to Data Collection Platforms (e.g. reset, channel change, etc.)
- Additional Protocol Open Binary

Potential Features in Development

• Enhanced DCP protocols with improved Error Correction



## **DCS Commanding Update**



### There are two efforts underway in parallel to reestablish DCP Command (DCPC) Capability

- Microcom led DCS Command Demonstration
  - End to End Command Capability (User Interface, Modulator, Receiver)
    - More in Skip & Brett's presentations
- Goddard / Geo Program led DCS Receiver Development
  - Focused on portable/fieldable receiver development
    - Evaluating alternate modulation characteristics to enable low-cost receiver



## **DCS Commanding Update**



### There are two efforts underway in parallel to reestablish DCP Command (DCPC) Capability

- Microcom led DCS Command Demonstration
  - End to End Command Capability (User Interface, Modulator, Receiver)
    - More in Skip & Brett's presentations
- Goddard / Geo Program led DCS Receiver Development
  - Focused on portable/fieldable receiver development
    - Evaluating alternate modulation characteristics to enable low-cost receiver

Goal is to demonstrate fieldable DCPC receiver and release an engineering reference design for later manufacturer development for GOES-R & GeoXO





#### **Goddard Modulator & Receiver - Updates**

- Developed and deployed FHSS code for card to card transmission of data (468 MHz only)
  - Bench testing successful with modulator and receiver
- Developed and deployed rack ready modulator system for installation at WCDAS
- Successfully transmitted FHSS modulated signal through WCDAS and GOES-E spacecraft
- Received FHSS signal via WCDAS ground antennas (DCS Pilot) and confirmed receipt on GeoXO receiver (~11/23)
- Reduced symbol rate (started at ~1500 sps, currently at 500)
- Changed DCPC Transponder on GOES-16 from Automatic Level Control to Fixed Gain Mode (02/24)
- Achieved initial synchronization between modulator and receiver → Tuning on-going









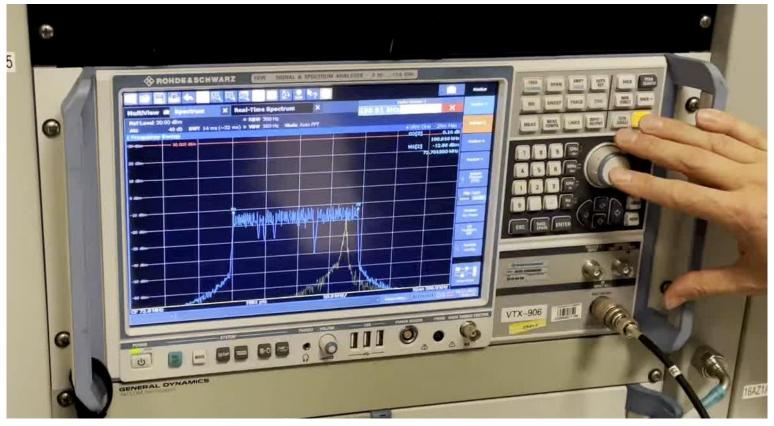
GeoXO 2-Way Demo(FHSS) – Latest Configuration			
Bandwidth	100 kHz		
Number of Hops	60		
Hop Dwell Time	0.1 seconds		
Hop Frequency Spacing	12.5kHz (minimum)		
Hop Cycle	6.0 seconds		
Modulation	(G)MSK		
Data Rate	500 bps		
DataWhitening	PN9		

GeoXO DCPC Modulator Adjacent to Microcom DCPC Modulator





### GeoXO DCPC FHSS Signal at the WCDAS IFDS







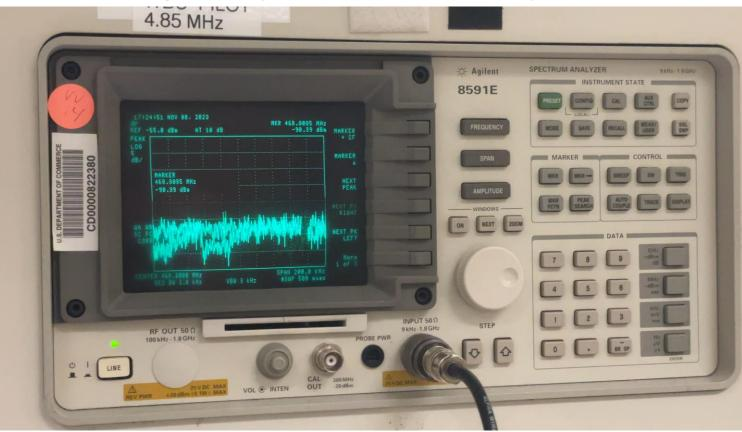


### GeoXO DCPC Receiver & Antenna Testing





GeoXO DCPC Signal Receipt via "Ideal" Antenna / Amp / Filter @ WCDAS





# **GSFC Receiver Major Tasks**



### CY2023

- Develop initial proof of concept modulator and receiver
- Integrate Command Handling Card w/ DCP and Ti Receiver
- Perform bench testing of RF link (8/23) and DCP interface
- Integrate proof of concept to WCDAS IF and receiver to DCP to begin end to end proof of concept testing

### CY2024

- Continue end to end link testing & tuning IN PROGRESS
- Begin initial field testing of proof of concept receiver with NOAA (NOS)
- Field testing of GOES-R receiver with NOAA (NOS & NDBC)
- Expanded field testing with external DCS users (USGS & more) TBD
- Definition of Engineering Reference Design Timing TBD CY2025
- Release of Engineering Reference Design / Transition to DCP Manufacturers



## **Commercial Command Link Development**



### Updates

- Geo Program has purchased multiple commercial IoT devices to test in support of alternative DCS command link capabilities
  - SpaceX Swarm Development Kit w/ M138 Modem
    - Successfully sent messages to receiver via Swarm cloud interface
    - Next step: Development kit interface to DCP
    - Note: Swarm is currently testing direct-to-device connectivity, although current test is using legacy VHF LEO based system
  - Orbcomm ST2100 Modem Dev Kit (uses Inmarsat GEO link)
    - Hardware on hand
  - CLS Argos Meloa Modem (Argos DCS Leo)
    - Hardware on hand
    - Performed initial hardware familiarization



# **Commercial Link Example**

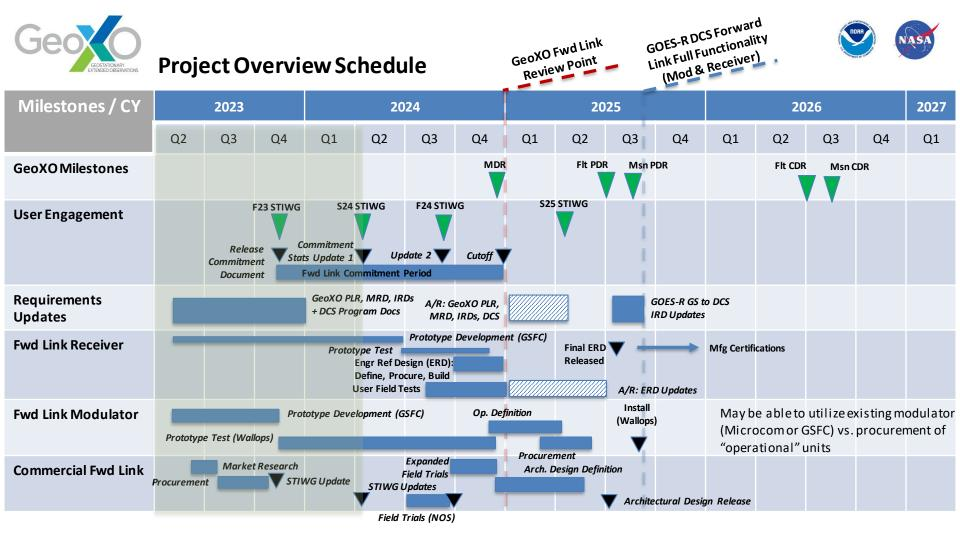




SpaceX / Swarm Evaluation Kit @ NOAA National Ocean Service



Swarm M138 Modem (PCIe Form Factor) Installed in Evaluation Kit







# Thank you

For more information visit www.goes-r.gov CONNECT WITH US!

www.facebook.com/GOESRsatellite www.youtube.com/user/NOAASatellites twitter.com/NOAASatellites www.flickr.com/photos/noaasatellites



0.6



## BACKUP SLIDES

